

This document presents a concise profile of Argyle based on the following three topic areas:

Demographic and Social Data

- Population
- Race and Ethnicity
- Age
- Household Type
- Citizenship
- Educational Attainment

Economic Data

- Labor Force Participation and Employment
- Industry
- Household Income
- Poverty
- Broadband Internet
- Health Insurance

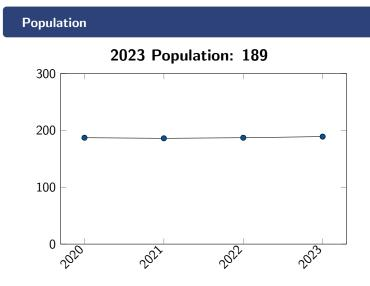
Housing Data

- Occupancy
- Tenure and Mortgage Status
- Median Housing Costs
- Housing Cost-Burdened Households
- Vehicles Available
- Year Structure Built

All data in this profile reflect municipal boundaries as of January 1, 2022. Population totals are from the Census Bureau's City Population Estimates program, 2023 vintage; all other data come the from the Census Bureau's 2022 American Community Survey 5-year estimates. Please note that percents may not sum to 100% due to rounding.

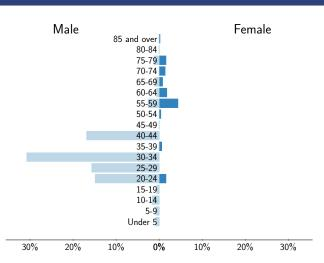
Questions? Please contact Claire Chan, GMA Research Analyst, at cchan@gacities.com.

Argyle: Demographic and Social



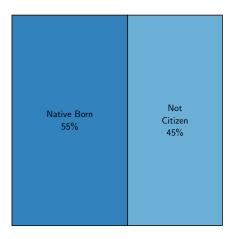


Age



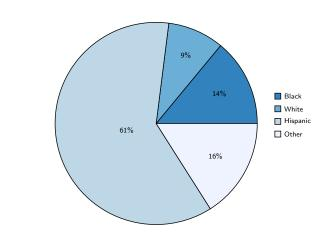
Source: American Community Survey, 2022 5-year estimates, table B01001

Citizenship



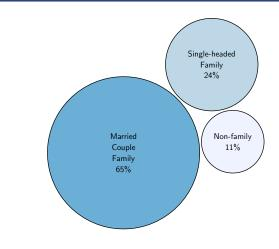
Source: American Community Survey, 2022 5-year estimates, table B05002

Race and Ethnicity



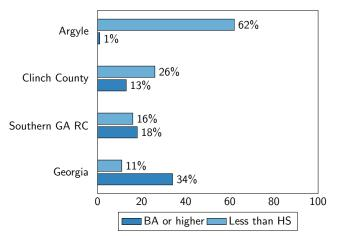
Source: American Community Survey, 2022 5-year estimates, table B03002

Household Type



Source: American Community Survey, 2022 5-year estimates, table B11001

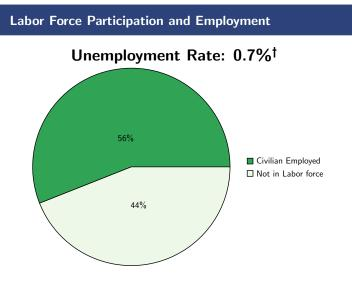
Educational Attainment



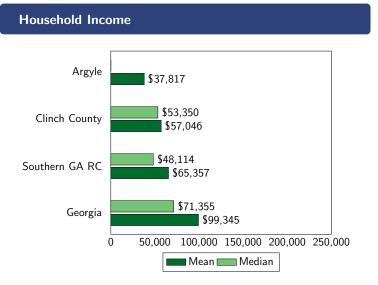
Source: American Community Survey, 2022 5-year estimates, table B15002



Argyle: Economic



Source: American Community Survey, 2022 5-year estimates, table B23001 $^\dagger Note:$ Unemployment rate is based upon the civilian labor force.



Source: American Community Survey, 2022 5-year estimates, tables B19013 and B19025

Broadband Internet

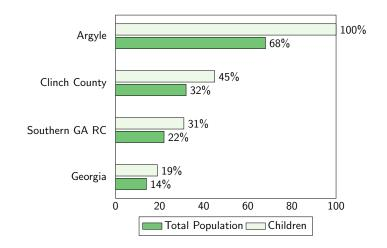
Source: American Community Survey, 2022 5-year estimates, table B28002

Industry

Agriculture, forestry, fishing and hunting, and mining	3%
Construction	0%
Manufacturing	0%
Wholesale Trade	0%
Retail Trade	0%
Transportation and warehousing, and utilities	0%
Information	0%
Finance and insurance, real estate, rental, leasing	0%
Professional, scientific, mgt, administrative, waste mgt	0%
Educational services, and health care and social assistance	9%
Arts, entertainment, recreation, accommodation, food	3%
service	
Other services, except public administration	85%
Public administration	0%

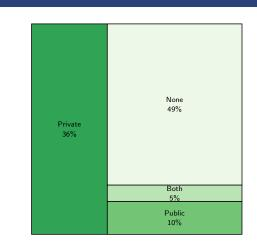
Source: American Community Survey, 2022 5-year estimates, table C24030

Poverty



Source: American Community Survey, 2022 5-year estimates, table B17010

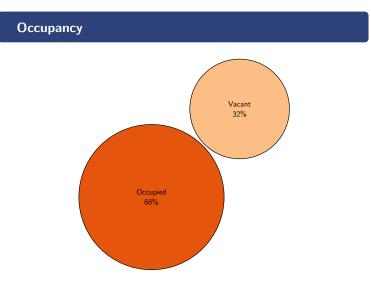
Health Insurance



Source: American Community Survey, 2022 5-year estimates, table B18135



Argyle: Housing



Source: American Community Survey, 2022 5-year estimates, table B25002

Median Housing Costs

Argyle

Clinch County

Southern GA RC

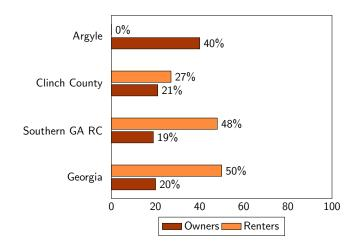
Georgia

Vehicles Available

0

Source: American Community Survey, 2022 5-year estimates, tables B25009 and B25081

Housing Cost-Burdened Households



Source: American Community Survey, 2022 5-year estimates, tables B25088 and B25064

500

\$661

\$644

\$706

\$705

\$807

1,000

\$1,221

\$1,207

Owners 💳 Renters

1,500

2,000

2,500

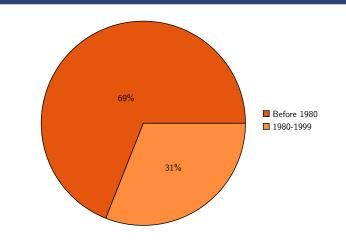
\$547

3+ 28% 1 vehicle 52% 2 vehicles 20%

Source: American Community Survey, 2022 5-year estimates, table B25044

Source: American Community Survey, 2022 5-year estimates, tables B25091 and B25070

Year Structure Built



Source: American Community Survey, 2022 5-year estimates, table B25034



Tenure and Mortgage Status

