

This document presents a concise profile of Augusta based on the following three topic areas:

## Demographic and Social Data

- Population
- Race and Ethnicity
- Age
- Household Type
- Citizenship
- Educational Attainment

#### Economic Data

- Labor Force Participation and Employment
- Industry
- Household Income
- Poverty
- Broadband Internet
- Health Insurance

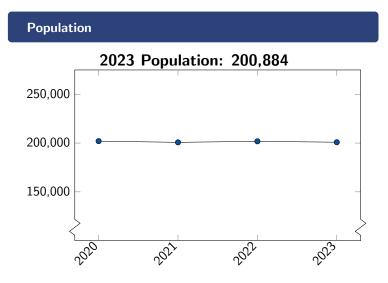
#### Housing Data

- Occupancy
- Tenure and Mortgage Status
- Median Housing Costs
- Housing Cost-Burdened Households
- Vehicles Available
- Year Structure Built

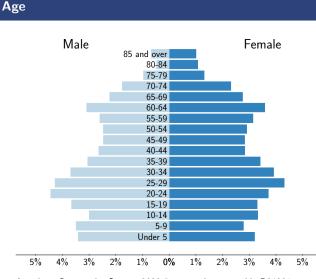
All data in this profile reflect municipal boundaries as of January 1, 2022. Population totals are from the Census Bureau's City Population Estimates program, 2023 vintage; all other data come the from the Census Bureau's 2022 American Community Survey 5-year estimates. Please note that percents may not sum to 100% due to rounding.

Questions? Please contact Claire Chan, GMA Research Analyst, at cchan@gacities.com.

# Augusta: Demographic and Social

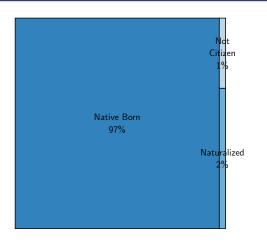


Source: U.S. Census Bureau, City Population Estimates, 2023 vintage



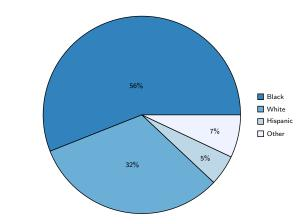
Source: American Community Survey, 2022 5-year estimates, table B01001

### Citizenship



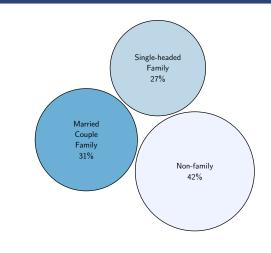
Source: American Community Survey, 2022 5-year estimates, table B05002





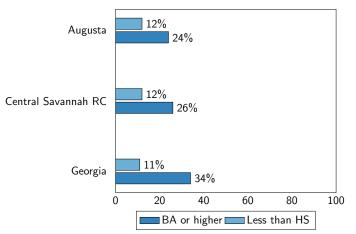
Source: American Community Survey, 2022 5-year estimates, table B03002

## Household Type



Source: American Community Survey, 2022 5-year estimates, table B11001

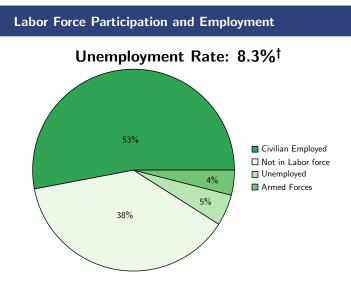
#### **Educational Attainment**



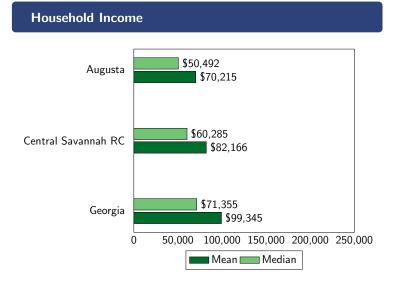
Source: American Community Survey, 2022 5-year estimates, table B15002



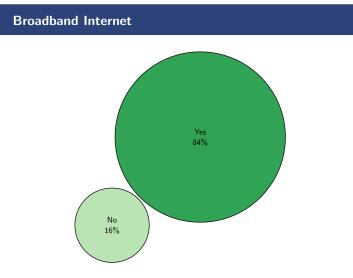
# Augusta: Economic



Source: American Community Survey, 2022 5-year estimates, table B23001  $^\dagger Note:$  Unemployment rate is based upon the civilian labor force.



Source: American Community Survey, 2022 5-year estimates, tables B19013 and B19025



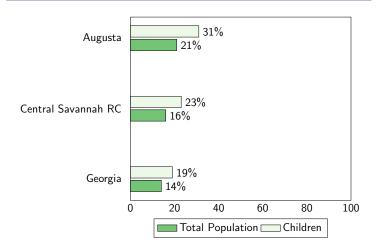
Source: American Community Survey, 2022 5-year estimates, table B28002

### Industry

Agriculture, forestry, fishing and hunting, and mining	0%
Construction	6%
Manufacturing	11%
Wholesale Trade	1%
Retail Trade	12%
Transportation and warehousing, and utilities	6%
Information	1%
Finance and insurance, real estate, rental, leasing	3%
Professional, scientific, mgt, administrative, waste mgt	14%
Educational services, and health care and social assistance	24%
Arts, entertainment, recreation, accommodation, food	12%
service	
Other services, except public administration	5%
Public administration	5%

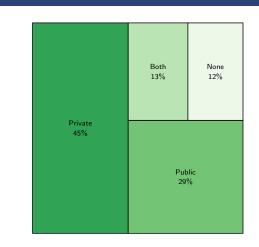
Source: American Community Survey, 2022 5-year estimates, table C24030

### Poverty



Source: American Community Survey, 2022 5-year estimates, table B17010

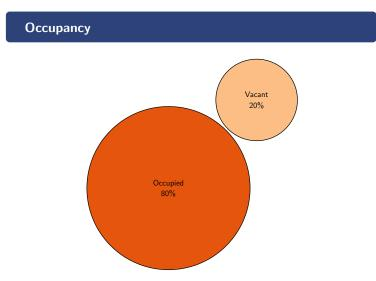
#### **Health Insurance**



Source: American Community Survey, 2022 5-year estimates, table B18135



# Augusta: Housing



Source: American Community Survey, 2022 5-year estimates, table B25002

**Median Housing Costs** 

**Vehicles Available** 

\$1,023 Augusta \$922 \$991 Central Savannah RC \$946 \$1,221 Georgia \$1,207 0 500 1,000 1,500 2,000 2,500 Owners 🗾 Renters

Source: American Community Survey, 2022 5-year estimates, tables B25088 and B25064

3+ None 10% 1 vehicle 42% 2 vehicles 29%

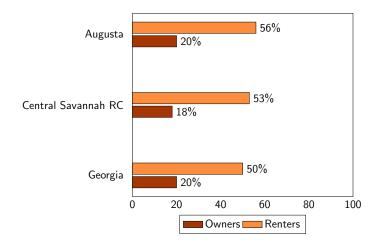
Source: American Community Survey, 2022 5-year estimates, table B25044

#### Tenure and Mortgage Status



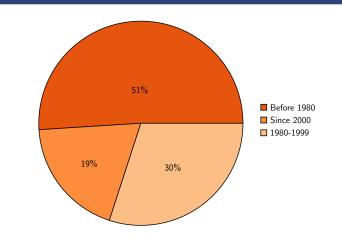
Source: American Community Survey, 2022 5-year estimates, tables B25009 and B25081

### Housing Cost-Burdened Households



Source: American Community Survey, 2022 5-year estimates, tables B25091 and B25070

## Year Structure Built



Source: American Community Survey, 2022 5-year estimates, table B25034

