

This document presents a concise profile of Eatonton based on the following three topic areas:

Demographic and Social Data

- Population
- Race and Ethnicity
- Age
- Household Type
- Citizenship
- Educational Attainment

Economic Data

- Labor Force Participation and Employment
- Industry
- Household Income
- Poverty
- Broadband Internet
- Health Insurance

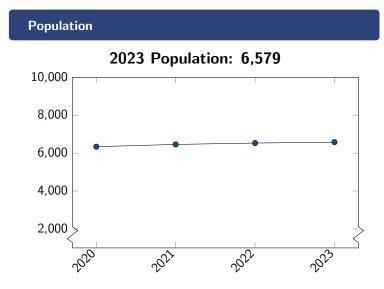
Housing Data

- Occupancy
- Tenure and Mortgage Status
- Median Housing Costs
- Housing Cost-Burdened Households
- Vehicles Available
- Year Structure Built

All data in this profile reflect municipal boundaries as of January 1, 2022. Population totals are from the Census Bureau's City Population Estimates program, 2023 vintage; all other data come the from the Census Bureau's 2022 American Community Survey 5-year estimates. Please note that percents may not sum to 100% due to rounding.

Questions? Please contact Claire Chan, GMA Research Analyst, at cchan@gacities.com.

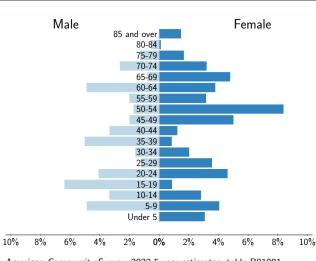
Eatonton: Demographic and Social





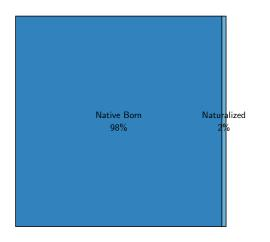
Source: 0.5. Census Bureau, City Population Estimates, 2025 Vin



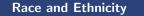


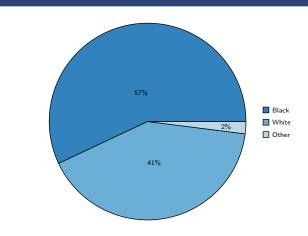
Source: American Community Survey, 2022 5-year estimates, table B01001

Citizenship



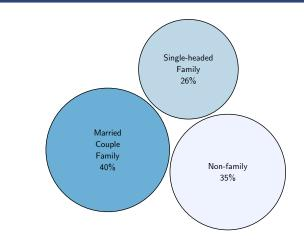
Source: American Community Survey, 2022 5-year estimates, table B05002





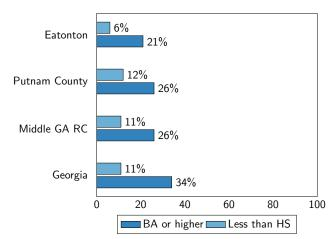
Source: American Community Survey, 2022 5-year estimates, table B03002

Household Type



Source: American Community Survey, 2022 5-year estimates, table B11001

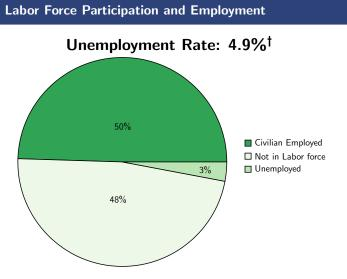
Educational Attainment



Source: American Community Survey, 2022 5-year estimates, table B15002



Eatonton: Economic

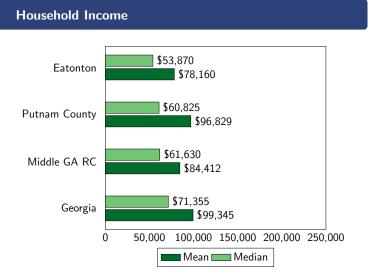


Source: American Community Survey, 2022 5-year estimates, table B23001 † **Note:** Unemployment rate is based upon the civilian labor force.

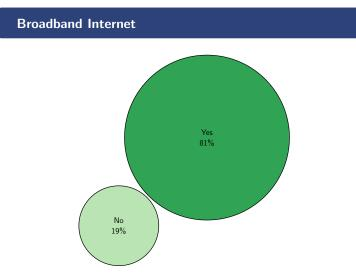
Industry

Construction2Manufacturing13Wholesale Trade0Retail Trade17Transportation and warehousing, and utilities4Information1)%
Manufacturing13Wholesale Trade0Retail Trade17Transportation and warehousing, and utilities4Information1	3%)%
Wholesale Trade0Retail Trade17Transportation and warehousing, and utilities4Information1)%
Retail Trade17Transportation and warehousing, and utilities4Information1	
Transportation and warehousing, and utilities4Information1	,0/
Information 1	/0
	1%
	%
Finance and insurance, real estate, rental, leasing 8	3%
Professional, scientific, mgt, administrative, waste mgt 10)%
Educational services, and health care and social assistance 32	2%
Arts, entertainment, recreation, accommodation, food 3	3%
service	
Other services, except public administration 2	2%
Public administration 6	

Source: American Community Survey, 2022 5-year estimates, table C24030

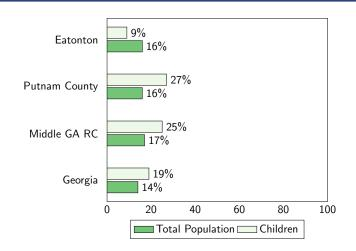


Source: American Community Survey, 2022 5-year estimates, tables B19013 and B19025



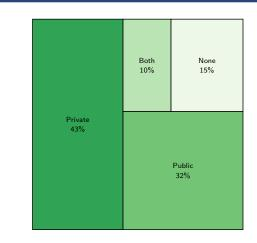
Source: American Community Survey, 2022 5-year estimates, table B28002

Poverty



Source: American Community Survey, 2022 5-year estimates, table B17010

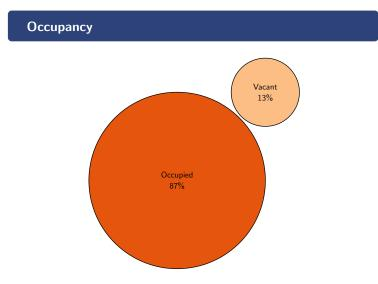
Health Insurance



Source: American Community Survey, 2022 5-year estimates, table B18135



Eatonton: Housing



Source: American Community Survey, 2022 5-year estimates, table B25002

Tenure and Mortgage Status



Source: American Community Survey, 2022 5-year estimates, tables B25009 and B25081

Median Housing Costs \$821 Eatonton \$931 \$934 Putnam County \$1,002 \$970 Middle GA RC \$970 \$1,221 Georgia \$1,207 0 500 1,000 1,500 2,000 2,500 Owners 🚃 Renters

Source: American Community Survey, 2022 5-year estimates, tables B25088 and B25064

Vehicles Available

 None

 3%

 3+

 32%

 1 vehicle

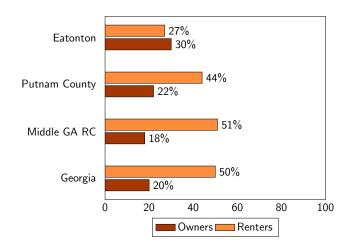
 41%

 2 vehicles

 23%

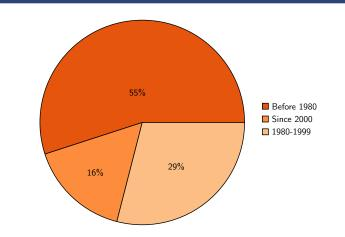
Source: American Community Survey, 2022 5-year estimates, table B25044

Housing Cost-Burdened Households



Source: American Community Survey, 2022 5-year estimates, tables B25091 and B25070

Year Structure Built



Source: American Community Survey, 2022 5-year estimates, table B25034

