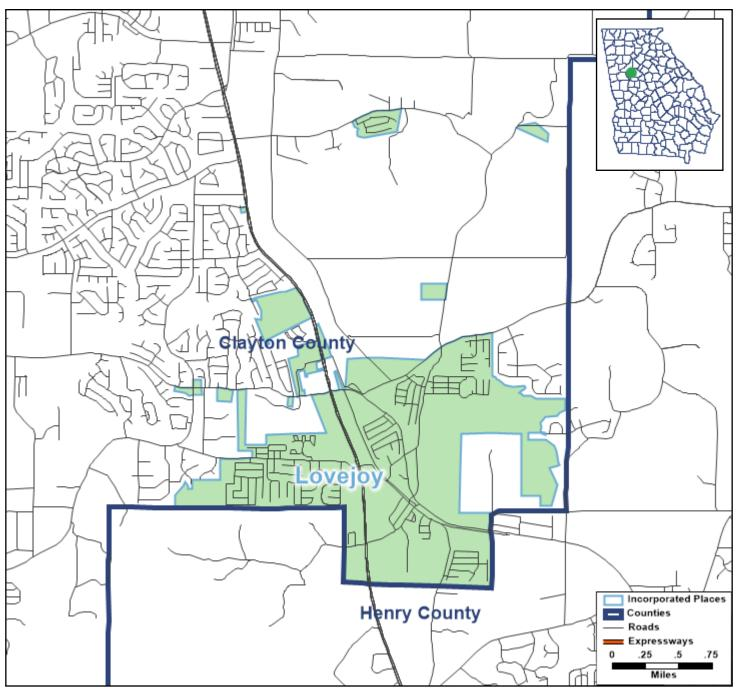
Lovejoy: 2024 GMA Member City Data Profile



This document presents a concise profile of Lovejoy based on the following three topic areas:

### Demographic and Social Data

- Population
- Race and Ethnicity
- Age
- Household Type
- Citizenship
- Educational Attainment

### Economic Data

- Labor Force Participation and Employment
- Industry
- Household Income
- Poverty
- Broadband Internet
- Health Insurance

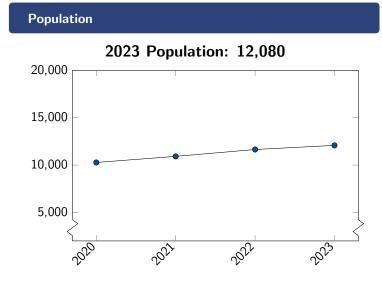
### Housing Data

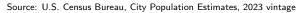
- Occupancy
- Tenure and Mortgage Status
- Median Housing Costs
- Housing Cost-Burdened Households
- Vehicles Available
- Year Structure Built

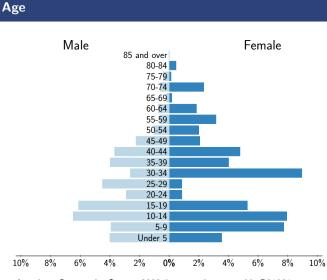
All data in this profile reflect municipal boundaries as of January 1, 2022. Population totals are from the Census Bureau's City Population Estimates program, 2023 vintage; all other data come the from the Census Bureau's 2022 American Community Survey 5-year estimates. Please note that percents may not sum to 100% due to rounding.

Questions? Please contact Claire Chan, GMA Research Analyst, at cchan@gacities.com.

# Lovejoy: Demographic and Social

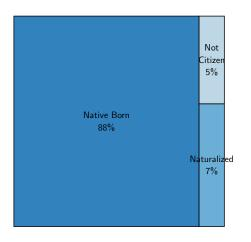




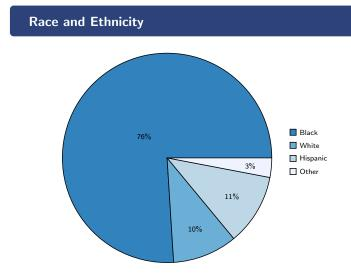


Source: American Community Survey, 2022 5-year estimates, table B01001

Citizenship

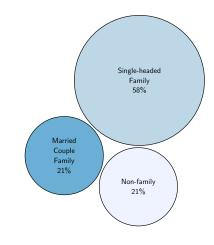


Source: American Community Survey, 2022 5-year estimates, table B05002



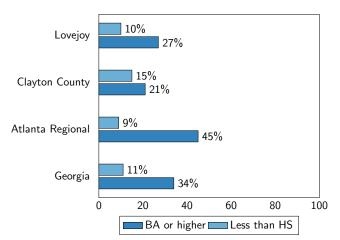
Source: American Community Survey, 2022 5-year estimates, table B03002

## Household Type



Source: American Community Survey, 2022 5-year estimates, table B11001

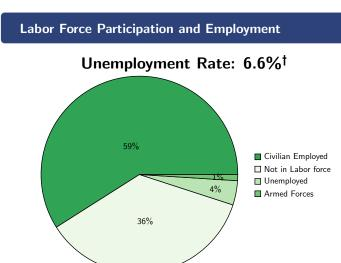
### **Educational Attainment**



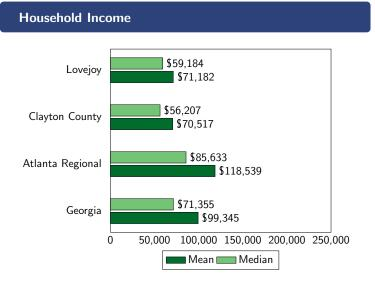
Source: American Community Survey, 2022 5-year estimates, table B15002



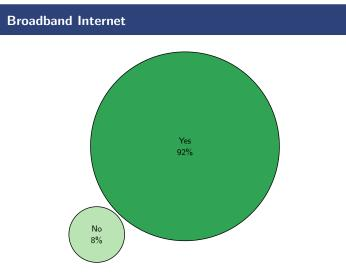
# Lovejoy: Economic



Source: American Community Survey, 2022 5-year estimates, table B23001  $^\dagger {\rm Note:}$  Unemployment rate is based upon the civilian labor force.



Source: American Community Survey, 2022 5-year estimates, tables B19013 and B19025



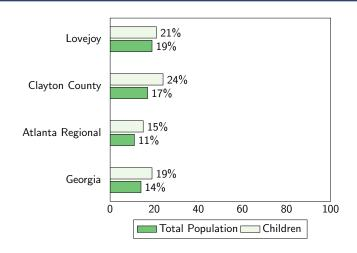
Source: American Community Survey, 2022 5-year estimates, table B28002

## Industry

Agriculture, forestry, fishing and hunting, and mining	0%
Construction	4%
Manufacturing	5%
Wholesale Trade	1%
Retail Trade	9%
Transportation and warehousing, and utilities	15%
Information	2%
Finance and insurance, real estate, rental, leasing	12%
Professional, scientific, mgt, administrative, waste mgt	6%
Educational services, and health care and social assistance	27%
Arts, entertainment, recreation, accommodation, food	4%
service	
Other services, except public administration	9%
Public administration	6%

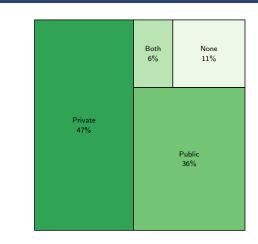
Source: American Community Survey, 2022 5-year estimates, table C24030

# Poverty



Source: American Community Survey, 2022 5-year estimates, table B17010

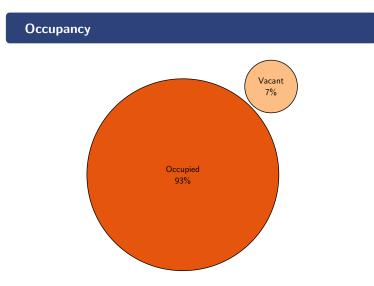
### **Health Insurance**



Source: American Community Survey, 2022 5-year estimates, table B18135

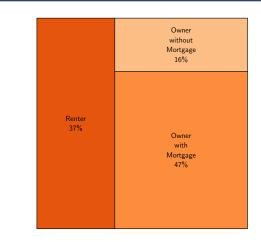


# Lovejoy: Housing

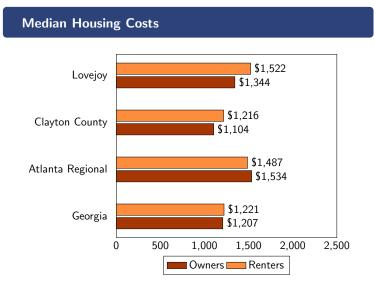


Source: American Community Survey, 2022 5-year estimates, table B25002

#### **Tenure and Mortgage Status**



Source: American Community Survey, 2022 5-year estimates, tables B25009 and B25081



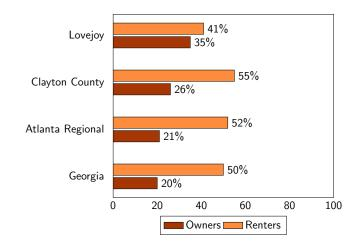
Source: American Community Survey, 2022 5-year estimates, tables B25088 and B25064

**Vehicles Available** 

3+ 9% None 3% 1 vehicle 43% 2 vehicles 44%

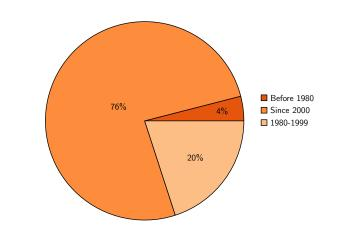
Source: American Community Survey, 2022 5-year estimates, table B25044

## Housing Cost-Burdened Households



Source: American Community Survey, 2022 5-year estimates, tables B25091 and B25070

## Year Structure Built



Source: American Community Survey, 2022 5-year estimates, table B25034

