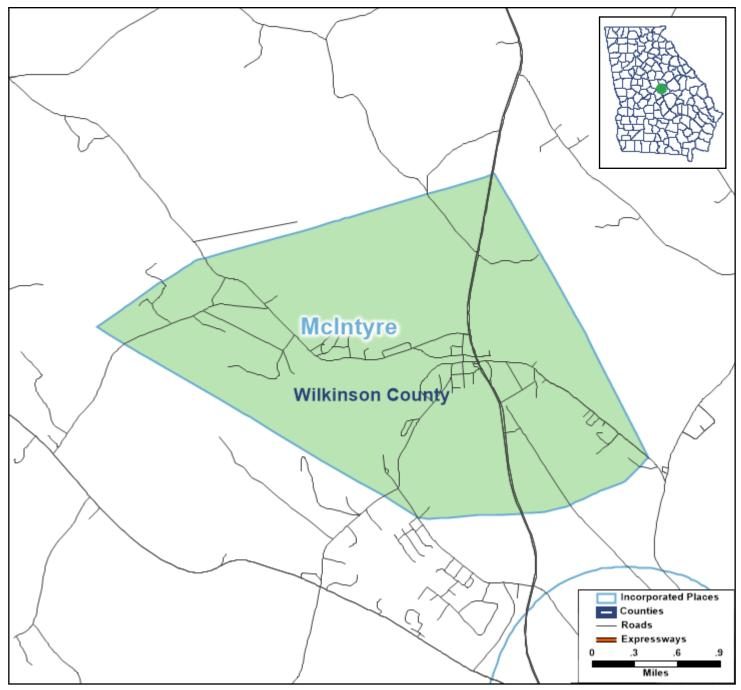
# McIntyre: 2024 GMA Member City Data Profile



This document presents a concise profile of McIntyre based on the following three topic areas:

#### **Demographic and Social Data**

- Population
- Race and Ethnicity
- Age
- Household Type
- Citizenship
- Educational Attainment

#### **Economic Data**

- Labor Force Participation and Employment
- Industry
- Household Income
- Poverty
- Broadband Internet
- Health Insurance

#### **Housing Data**

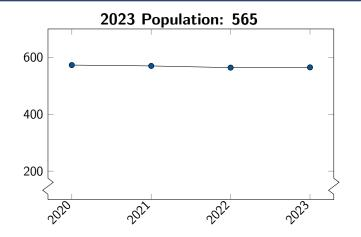
- Occupancy
- Tenure and Mortgage Status
- Median Housing Costs
- Housing Cost-Burdened Households
- Vehicles Available
- Year Structure Built

All data in this profile reflect municipal boundaries as of January 1, 2022. Population totals are from the Census Bureau's City Population Estimates program, 2023 vintage; all other data come the from the Census Bureau's 2022 American Community Survey 5-year estimates. Please note that percents may not sum to 100% due to rounding.

Questions? Please contact Claire Chan, GMA Research Analyst, at cchan@gacities.com.

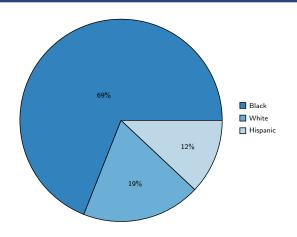
# McIntyre: Demographic and Social

### **Population**



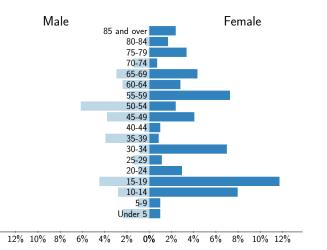
Source: U.S. Census Bureau, City Population Estimates, 2023 vintage

## Race and Ethnicity



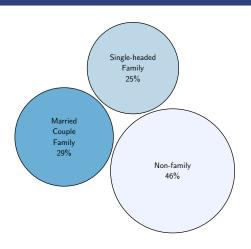
Source: American Community Survey, 2022 5-year estimates, table B03002

### Age




Source: American Community Survey, 2022 5-year estimates, table B01001

## Household Type



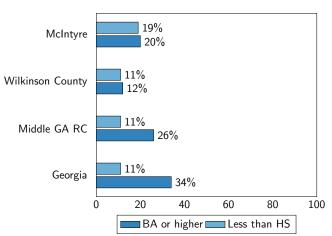
Source: American Community Survey, 2022 5-year estimates, table B11001

### Citizenship



Source: American Community Survey, 2022 5-year estimates, table B05002

# **Educational Attainment**

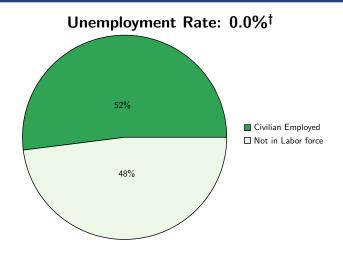


Source: American Community Survey, 2022 5-year estimates, table B15002



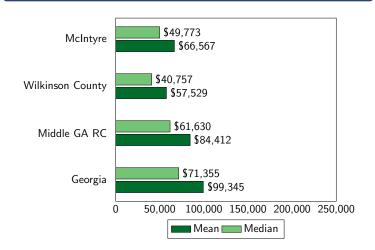
# McIntyre: Economic

# Labor Force Participation and Employment



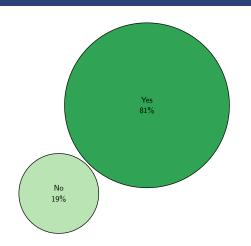
Source: American Community Survey, 2022 5-year estimates, table B23001  $^\dagger$  **Note**: Unemployment rate is based upon the civilian labor force.

# Household Income



Source: American Community Survey, 2022 5-year estimates, tables B19013 and B19025

### **Broadband Internet**



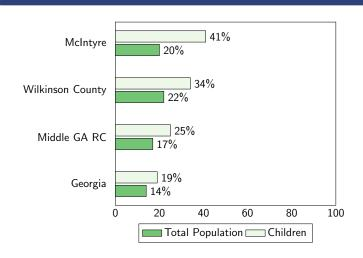
Source: American Community Survey, 2022 5-year estimates, table B28002

## Industry

Agriculture, forestry, fishing and hunting, and mining	1%
Construction	8%
Manufacturing	20%
Wholesale Trade	0%
Retail Trade	3%
Transportation and warehousing, and utilities	6%
Information	0%
Finance and insurance, real estate, rental, leasing	0%
Professional, scientific, mgt, administrative, waste mgt	6%
Educational services, and health care and social assistance	32%
Arts, entertainment, recreation, accommodation, food	3%
service	
Other services, except public administration	7%
Public administration	14%

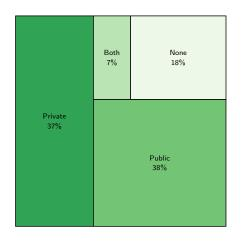
Source: American Community Survey, 2022 5-year estimates, table C24030

# **Poverty**



Source: American Community Survey, 2022 5-year estimates, table B17010

### **Health Insurance**

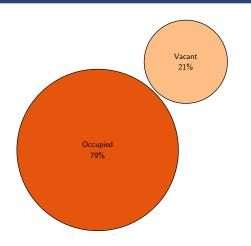


Source: American Community Survey, 2022 5-year estimates, table B18135



# McIntyre: Housing

## **Occupancy**



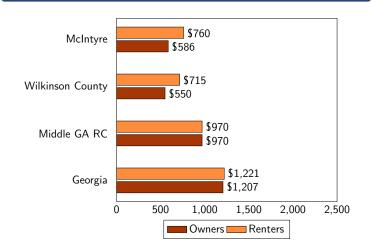
Source: American Community Survey, 2022 5-year estimates, table B25002

# Tenure and Mortgage Status



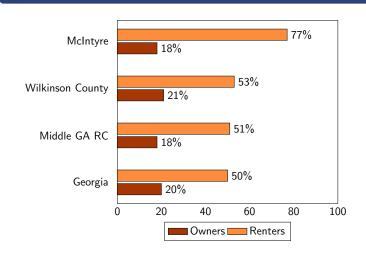
Source: American Community Survey, 2022 5-year estimates, tables B25009 and B25081

## **Median Housing Costs**



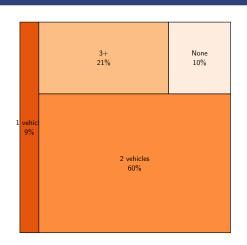
Source: American Community Survey, 2022 5-year estimates, tables B25088 and B25064

## **Housing Cost-Burdened Households**



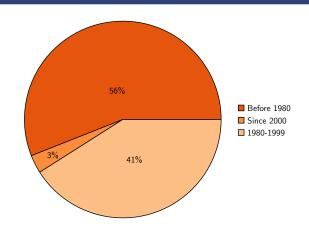
Source: American Community Survey, 2022 5-year estimates, tables B25091 and B25070

### **Vehicles Available**



Source: American Community Survey, 2022 5-year estimates, table B25044

# Year Structure Built



Source: American Community Survey, 2022 5-year estimates, table B25034

