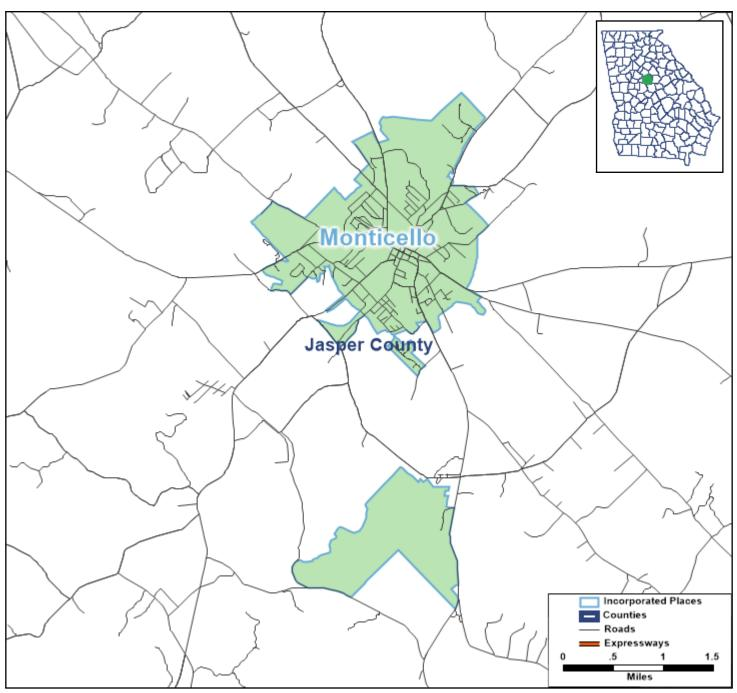
Monticello: 2024 GMA Member City Data Profile



This document presents a concise profile of Monticello based on the following three topic areas:

Demographic and Social Data

- Population
- Race and Ethnicity
- Age
- Household Type
- Citizenship
- Educational Attainment

Economic Data

- Labor Force Participation and Employment
- Industry
- Household Income
- Poverty
- Broadband Internet
- Health Insurance

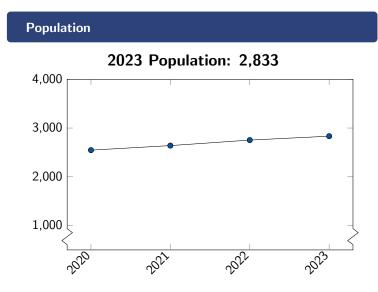
Housing Data

- Occupancy
- Tenure and Mortgage Status
- Median Housing Costs
- Housing Cost-Burdened Households
- Vehicles Available
- Year Structure Built

All data in this profile reflect municipal boundaries as of January 1, 2022. Population totals are from the Census Bureau's City Population Estimates program, 2023 vintage; all other data come the from the Census Bureau's 2022 American Community Survey 5-year estimates. Please note that percents may not sum to 100% due to rounding.

Questions? Please contact Claire Chan, GMA Research Analyst, at cchan@gacities.com.

Monticello: Demographic and Social

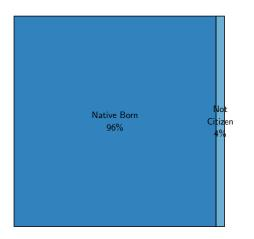




Age Male Female 85 and over 80-84 75-79 70-74 65-69 60-64 55-59 50-54 45-49 40-44 35-39 30-34 25-29 20-24 15-19 10-14 5-9 Under 5 8% 4% 6% 2% 0% 2% 4% 6% 8%

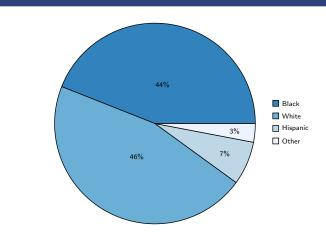
Source: American Community Survey, 2022 5-year estimates, table B01001

Citizenship



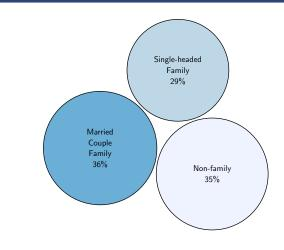
Source: American Community Survey, 2022 5-year estimates, table B05002

Race and Ethnicity



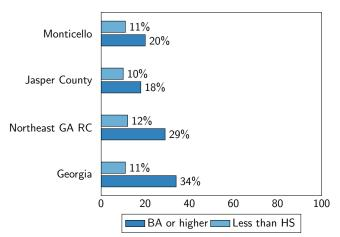
Source: American Community Survey, 2022 5-year estimates, table B03002

Household Type



Source: American Community Survey, 2022 5-year estimates, table B11001

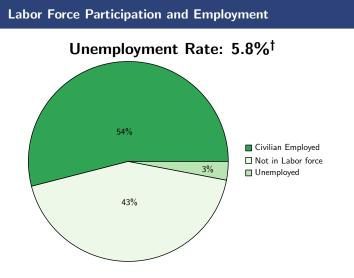
Educational Attainment



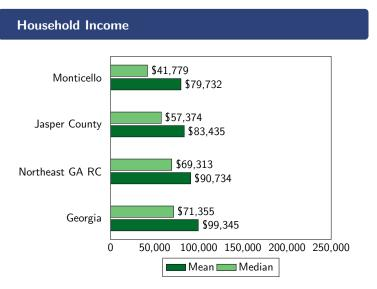
Source: American Community Survey, 2022 5-year estimates, table B15002



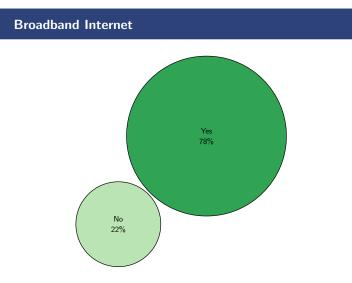
Monticello: Economic



Source: American Community Survey, 2022 5-year estimates, table B23001 † Note: Unemployment rate is based upon the civilian labor force.



Source: American Community Survey, 2022 5-year estimates, tables B19013 and B19025



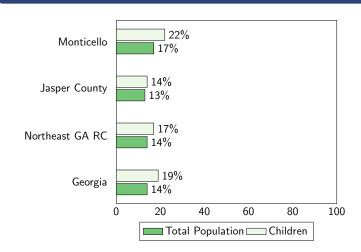
Source: American Community Survey, 2022 5-year estimates, table B28002

Industry

Agriculture, forestry, fishing and hunting, and mining	0%
Construction	3%
Manufacturing	21%
Wholesale Trade	0%
Retail Trade	5%
Transportation and warehousing, and utilities	9%
Information	0%
Finance and insurance, real estate, rental, leasing	10%
Professional, scientific, mgt, administrative, waste mgt	10%
Educational services, and health care and social assistance	24%
Arts, entertainment, recreation, accommodation, food	12%
service	
Other services, except public administration	3%
Public administration	3%

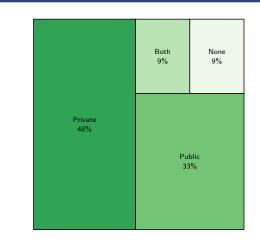
Source: American Community Survey, 2022 5-year estimates, table C24030





Source: American Community Survey, 2022 5-year estimates, table B17010

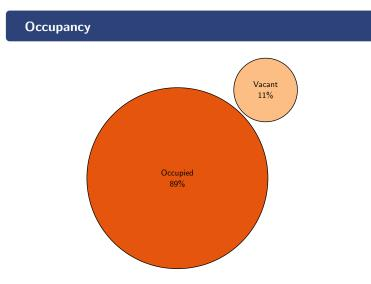
Health Insurance



Source: American Community Survey, 2022 5-year estimates, table B18135



Monticello: Housing



Source: American Community Survey, 2022 5-year estimates, table B25002

Source: American Community Survey, 2022 5-year estimates, tables B25009 and B25081

Owner without Mortgage 31%

Owner with Mortgage 24%

Median Housing Costs \$996 Monticello \$684 \$1,009 Jasper County \$935 \$1,076 Northeast GA RC \$1,165 \$1,221 Georgia \$1,207 0 500 1,000 1,500 2,000 2,500 Renters Owners 🗖

Source: American Community Survey, 2022 5-year estimates, tables B25088 and B25064

Vehicles Available

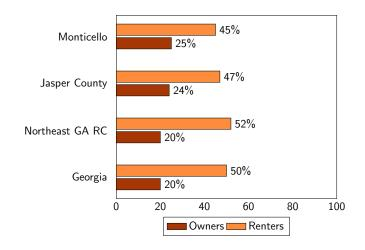
3+ None 11% 1 vehicle 33% 2 vehicles 32%

Source: American Community Survey, 2022 5-year estimates, table B25044

Housing Cost-Burdened Households

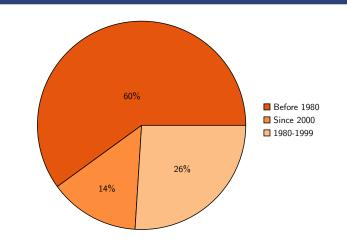
Renter 44%

Tenure and Mortgage Status



Source: American Community Survey, 2022 5-year estimates, tables B25091 and B25070

Year Structure Built



Source: American Community Survey, 2022 5-year estimates, table B25034

