

Rhine: 2024 GMA Member City Data Profile

This document presents a concise profile of Rhine based on the following three topic areas:

## Demographic and Social Data

- Population
- Race and Ethnicity
- Age
- Household Type
- Citizenship
- Educational Attainment

## Economic Data

- Labor Force Participation and Employment
- Industry
- Household Income
- Poverty
- Broadband Internet
- Health Insurance

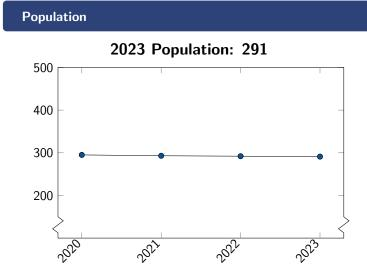
## Housing Data

- Occupancy
- Tenure and Mortgage Status
- Median Housing Costs
- Housing Cost-Burdened Households
- Vehicles Available
- Year Structure Built

All data in this profile reflect municipal boundaries as of January 1, 2022. Population totals are from the Census Bureau's City Population Estimates program, 2023 vintage; all other data come the from the Census Bureau's 2022 American Community Survey 5-year estimates. Please note that percents may not sum to 100% due to rounding.

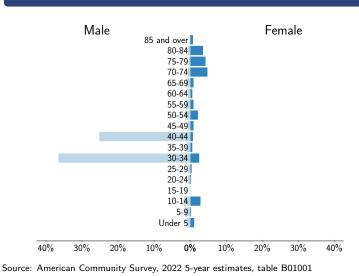
Questions? Please contact Claire Chan, GMA Research Analyst, at cchan@gacities.com.

## **Rhine: Demographic and Social**

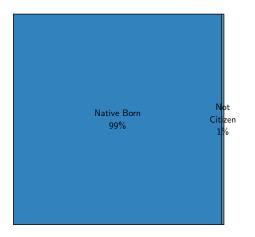


Source: U.S. Census Bureau, City Population Estimates, 2023 vintage

#### Age

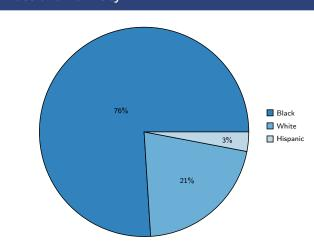


## Citizenship



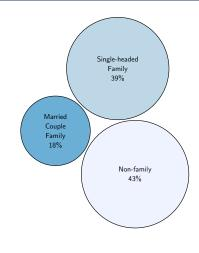
Source: American Community Survey, 2022 5-year estimates, table B05002





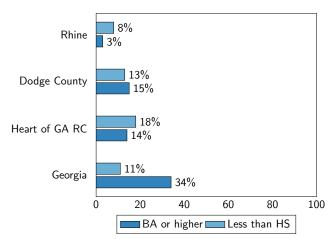
Source: American Community Survey, 2022 5-year estimates, table B03002

## Household Type



Source: American Community Survey, 2022 5-year estimates, table B11001

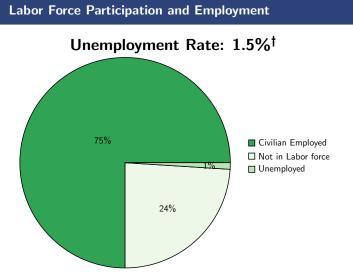
### **Educational Attainment**



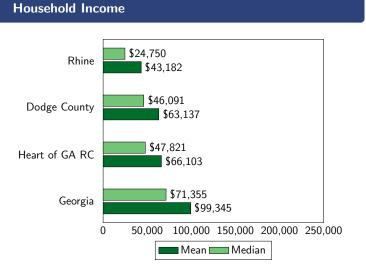
Source: American Community Survey, 2022 5-year estimates, table B15002



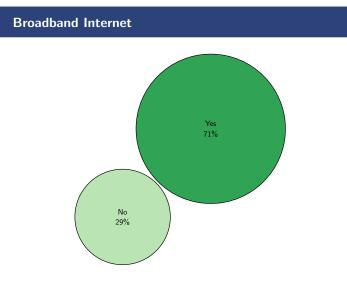
# **Rhine: Economic**



Source: American Community Survey, 2022 5-year estimates, table B23001  $^\dagger$ Note: Unemployment rate is based upon the civilian labor force.



Source: American Community Survey, 2022 5-year estimates, tables B19013 and B19025

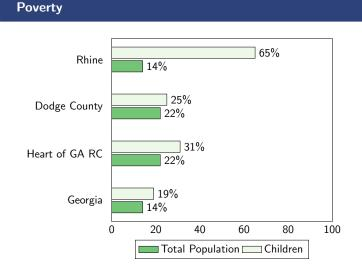


Source: American Community Survey, 2022 5-year estimates, table B28002

Industry

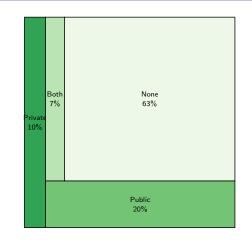
Agriculture, forestry, fishing and hunting, and mining	2%
Construction	1%
Manufacturing	50%
Wholesale Trade	0%
Retail Trade	3%
Transportation and warehousing, and utilities	2%
Information	0%
Finance and insurance, real estate, rental, leasing	0%
Professional, scientific, mgt, administrative, waste mgt	0%
Educational services, and health care and social assistance	5%
Arts, entertainment, recreation, accommodation, food	35%
service	
Other services, except public administration	0%
Public administration	3%

Source: American Community Survey, 2022 5-year estimates, table C24030



Source: American Community Survey, 2022 5-year estimates, table B17010

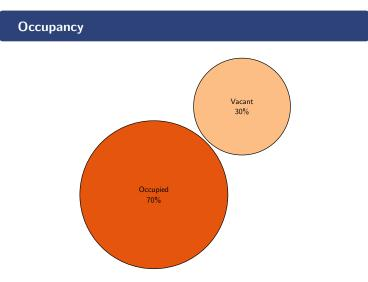
## Health Insurance



Source: American Community Survey, 2022 5-year estimates, table B18135

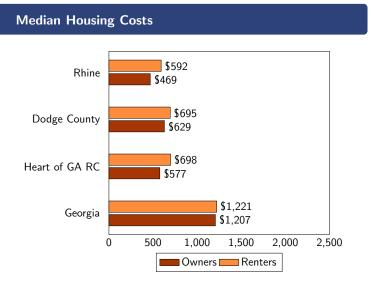


## **Rhine: Housing**



#### Source: American Community Survey, 2022 5-year estimates, table B25002

Source: American Community Survey, 2022 5-year estimates, tables B25009 and B25081



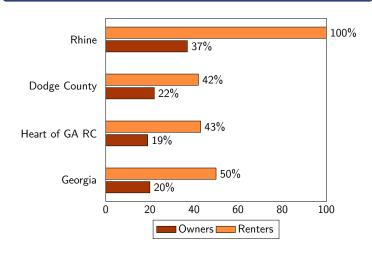
Source: American Community Survey, 2022 5-year estimates, tables B25088 and B25064

**Vehicles Available** 

3+ None 7% 1 vehicle 56% 2 vehicles 28%

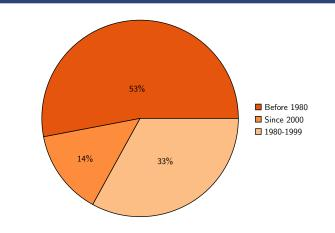
Source: American Community Survey, 2022 5-year estimates, table B25044

## Housing Cost-Burdened Households



Source: American Community Survey, 2022 5-year estimates, tables B25091 and B25070

## Year Structure Built



Source: American Community Survey, 2022 5-year estimates, table B25034



Tenure and Mortgage Status

