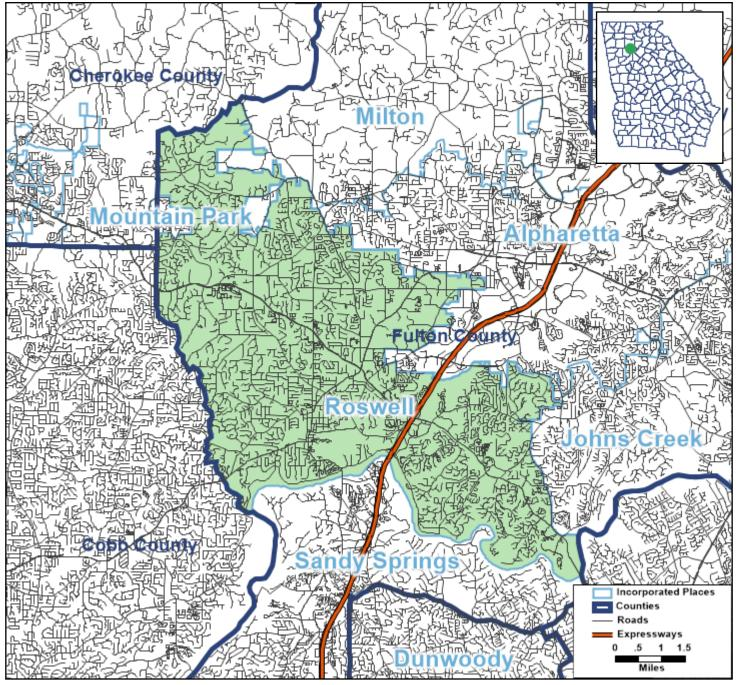
Roswell: 2024 GMA Member City Data Profile



This document presents a concise profile of Roswell based on the following three topic areas:

Demographic and Social Data

- Population
- Race and Ethnicity
- Age
- Household Type
- Citizenship
- Educational Attainment

Economic Data

- Labor Force Participation and Employment
- Industry
- Household Income
- Poverty
- Broadband Internet
- Health Insurance

Housing Data

- Occupancy
- Tenure and Mortgage Status
- Median Housing Costs
- Housing Cost-Burdened Households
- Vehicles Available
- Year Structure Built

All data in this profile reflect municipal boundaries as of January 1, 2022. Population totals are from the Census Bureau's City Population Estimates program, 2023 vintage; all other data come the from the Census Bureau's 2022 American Community Survey 5-year estimates. Please note that percents may not sum to 100% due to rounding.

Questions? Please contact Claire Chan, GMA Research Analyst, at cchan@gacities.com.

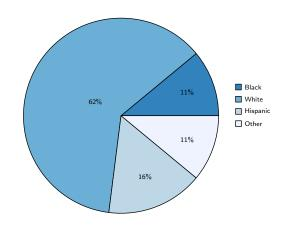
Roswell: Demographic and Social

Population

2023 Population: 91,706 100,000 80,000 60,000

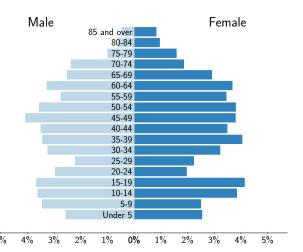
Source: U.S. Census Bureau, City Population Estimates, 2023 vintage

Race and Ethnicity



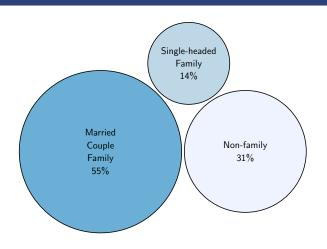
Source: American Community Survey, 2022 5-year estimates, table B03002

Age



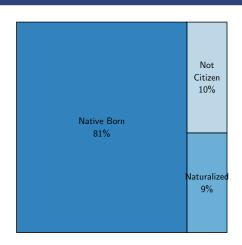
Source: American Community Survey, 2022 5-year estimates, table B01001

Household Type



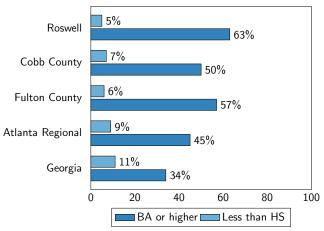
Source: American Community Survey, 2022 5-year estimates, table B11001

Citizenship



Source: American Community Survey, 2022 5-year estimates, table B05002

Educational Attainment



Source: American Community Survey, 2022 5-year estimates, table B15002



Roswell: Economic

Industry

Construction

Retail Trade

Information

Manufacturing

Wholesale Trade

Agriculture, forestry, fishing and hunting, and mining

Transportation and warehousing, and utilities

Other services, except public administration

Finance and insurance, real estate, rental, leasing

Professional, scientific, mgt, administrative, waste mgt

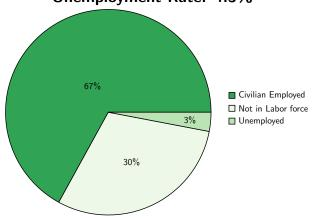
Arts, entertainment, recreation, accommodation, food

Source: American Community Survey, 2022 5-year estimates, table C24030

Educational services, and health care and social assistance

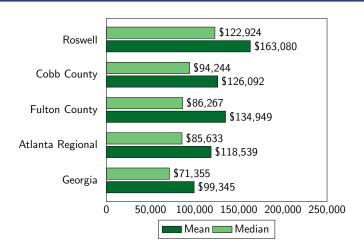
Labor Force Participation and Employment

Unemployment Rate: 4.3%[†]



Source: American Community Survey, 2022 5-year estimates, table B23001 [†]Note: Unemployment rate is based upon the civilian labor force.

Household Income

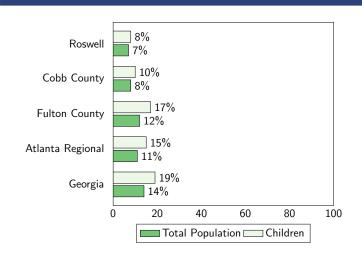


Source: American Community Survey, 2022 5-year estimates, tables B19013 and B19025

Poverty

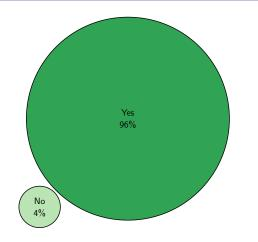
service

Public administration



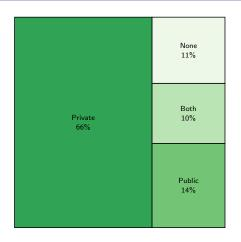
Source: American Community Survey, 2022 5-year estimates, table B17010

Broadband Internet



Source: American Community Survey, 2022 5-year estimates, table B28002

Health Insurance



Source: American Community Survey, 2022 5-year estimates, table B18135



0%

8%

7%

3%

9% 4%

5%

9%

21%

17%

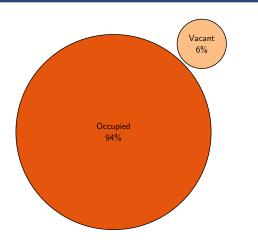
10%

4%

2%

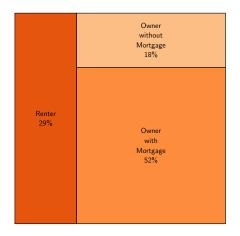
Roswell: Housing

Occupancy



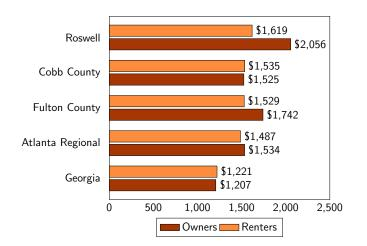
Source: American Community Survey, 2022 5-year estimates, table B25002

Tenure and Mortgage Status



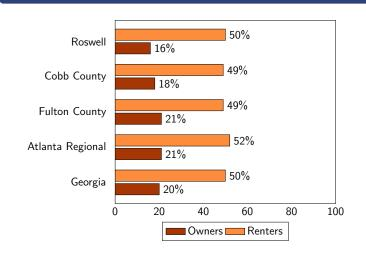
Source: American Community Survey, 2022 5-year estimates, tables B25009 and B25081

Median Housing Costs



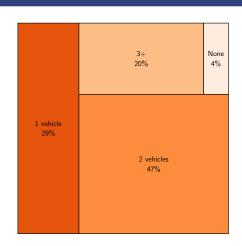
Source: American Community Survey, 2022 5-year estimates, tables B25088 and B25064

Housing Cost-Burdened Households



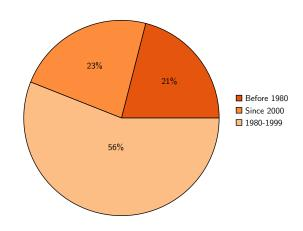
Source: American Community Survey, 2022 5-year estimates, tables B25091 and B25070

Vehicles Available



Source: American Community Survey, 2022 5-year estimates, table B25044

Year Structure Built



Source: American Community Survey, 2022 5-year estimates, table B25034

