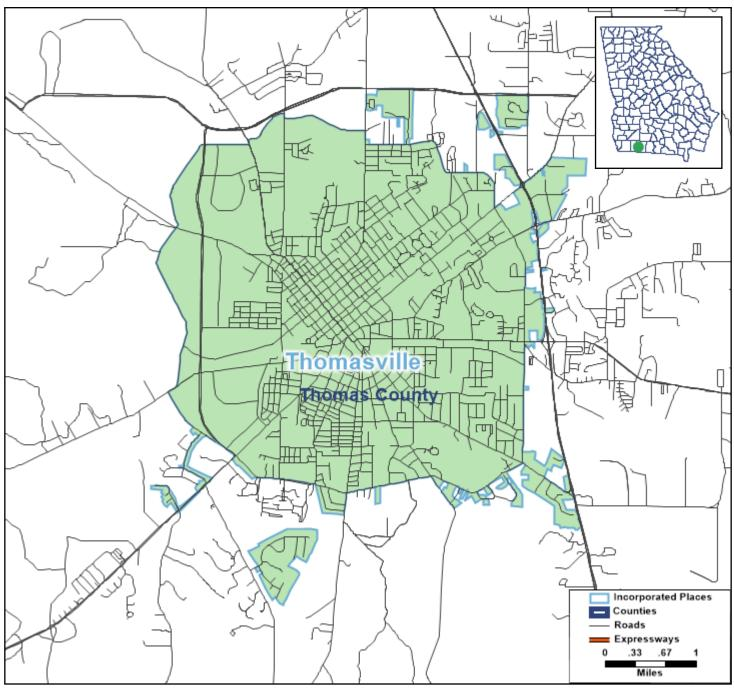
Thomasville: 2024 GMA Member City Data Profile



This document presents a concise profile of Thomasville based on the following three topic areas:

Demographic and Social Data

- Population
- Race and Ethnicity
- Age
- Household Type
- Citizenship
- Educational Attainment

Economic Data

- Labor Force Participation and Employment
- Industry
- Household Income
- Poverty
- Broadband Internet
- Health Insurance

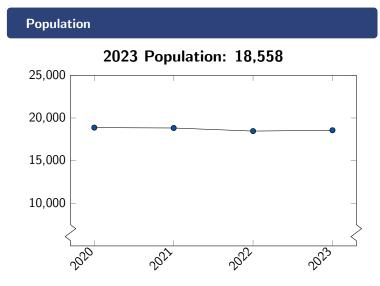
Housing Data

- Occupancy
- Tenure and Mortgage Status
- Median Housing Costs
- Housing Cost-Burdened Households
- Vehicles Available
- Year Structure Built

All data in this profile reflect municipal boundaries as of January 1, 2022. Population totals are from the Census Bureau's City Population Estimates program, 2023 vintage; all other data come the from the Census Bureau's 2022 American Community Survey 5-year estimates. Please note that percents may not sum to 100% due to rounding.

Questions? Please contact Claire Chan, GMA Research Analyst, at cchan@gacities.com.

Thomasville: Demographic and Social

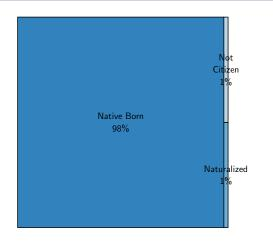


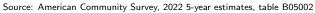
Source: U.S. Census Bureau, City Population Estimates, 2023 vintage

Age Male Female 85 and over 80-84 75-79 70-74 65-69 60-64 55-59 50-54 45-49 40-44 35-39 30-34 25-29 20-24 15-19 10-14 5-9 Under 5 5% 4% 3% 2% 1% 0% 1% 2% 3% 4% 5%

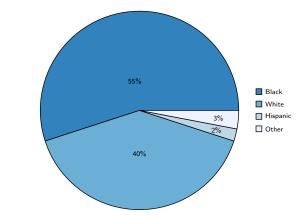
Source: American Community Survey, 2022 5-year estimates, table B01001

Citizenship



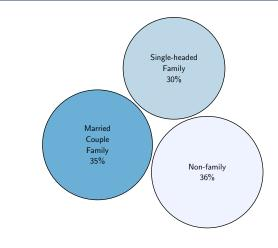


Race and Ethnicity



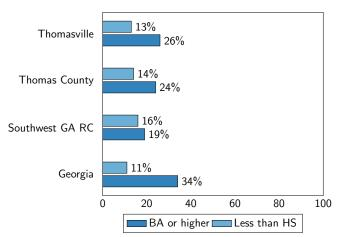
Source: American Community Survey, 2022 5-year estimates, table B03002

Household Type



Source: American Community Survey, 2022 5-year estimates, table B11001

Educational Attainment



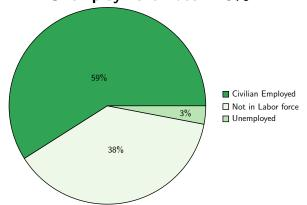
Source: American Community Survey, 2022 5-year estimates, table B15002



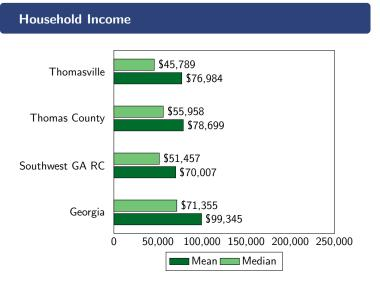
Thomasville: Economic



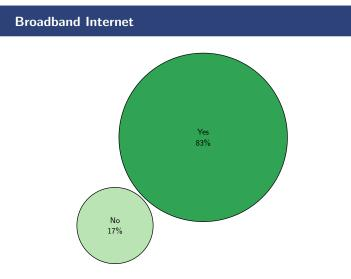




Source: American Community Survey, 2022 5-year estimates, table B23001 [†]Note: Unemployment rate is based upon the civilian labor force.



Source: American Community Survey, 2022 5-year estimates, tables B19013 and B19025



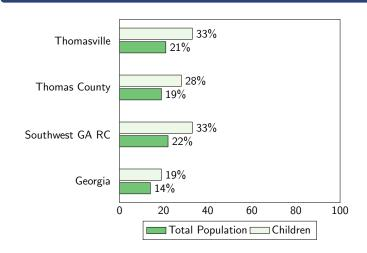
Source: American Community Survey, 2022 5-year estimates, table B28002

Industry

Agriculture, forestry, fishing and hunting, and mining	4%
Construction	4%
Manufacturing	6%
Wholesale Trade	2%
Retail Trade	13%
Transportation and warehousing, and utilities	4%
Information	1%
Finance and insurance, real estate, rental, leasing	4%
Professional, scientific, mgt, administrative, waste mgt	11%
Educational services, and health care and social assistance	29%
Arts, entertainment, recreation, accommodation, food	12%
service	
Other services, except public administration	6%
Public administration	5%

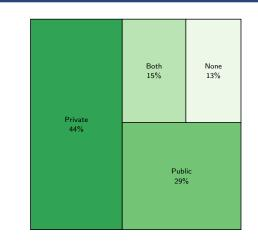
Source: American Community Survey, 2022 5-year estimates, table C24030

Poverty



Source: American Community Survey, 2022 5-year estimates, table B17010

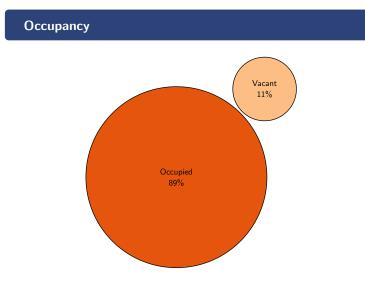
Health Insurance



Source: American Community Survey, 2022 5-year estimates, table B18135



Thomasville: Housing

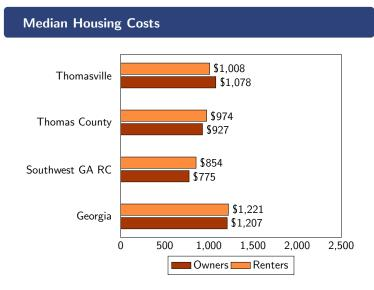


Source: American Community Survey, 2022 5-year estimates, table B25002

Tenure and Mortgage Status



Source: American Community Survey, 2022 5-year estimates, tables B25009 and B25081



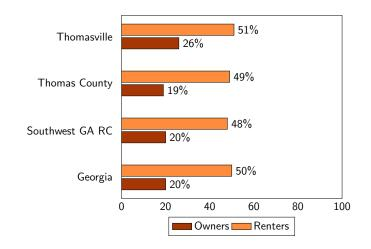
Source: American Community Survey, 2022 5-year estimates, tables B25088 and B25064

Vehicles Available

3+ None 7% 1 vehicle 42% 2 vehicles 34%

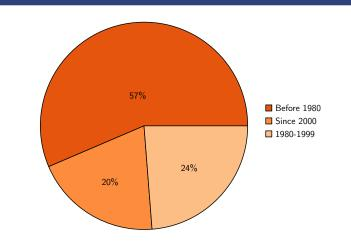
Source: American Community Survey, 2022 5-year estimates, table B25044

Housing Cost-Burdened Households



Source: American Community Survey, 2022 5-year estimates, tables B25091 and B25070

Year Structure Built



Source: American Community Survey, 2022 5-year estimates, table B25034

